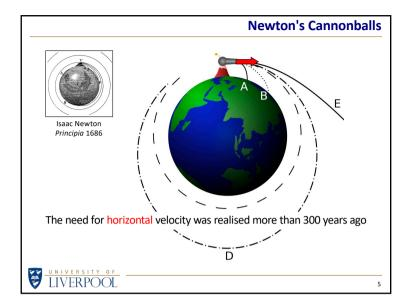




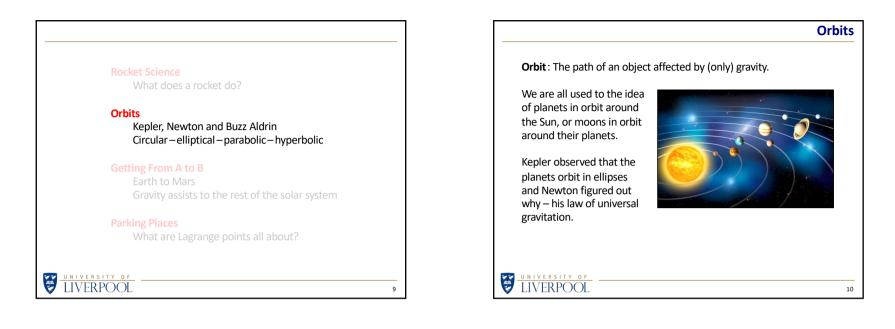
-1-

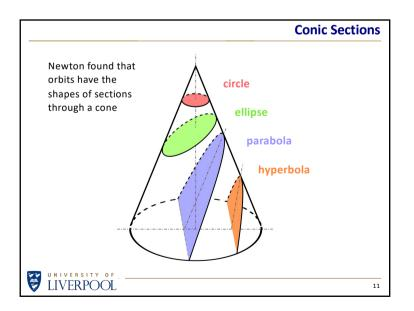


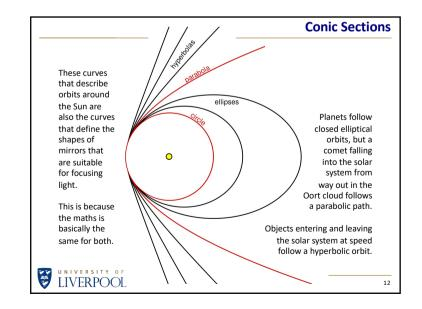




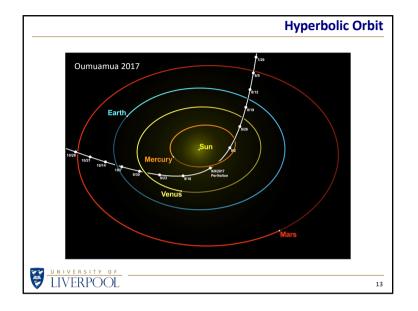


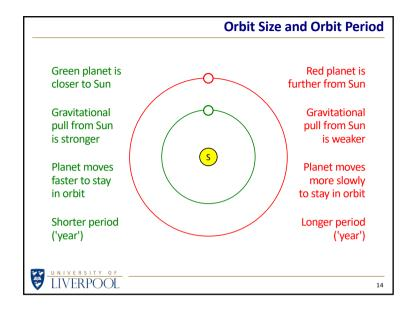


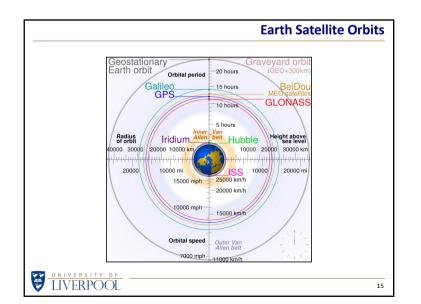


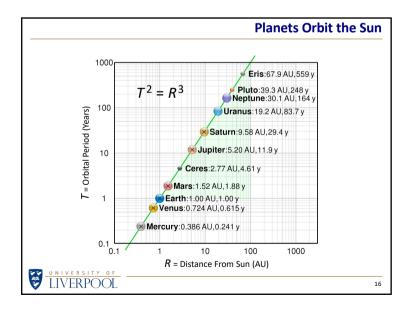



-3-




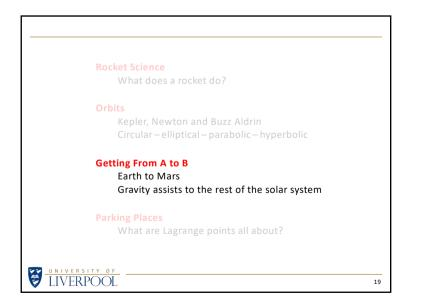







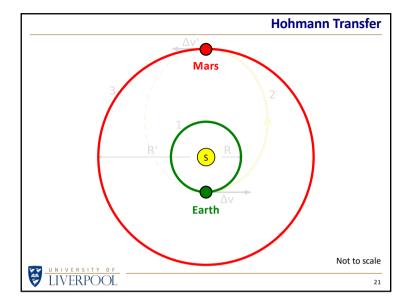


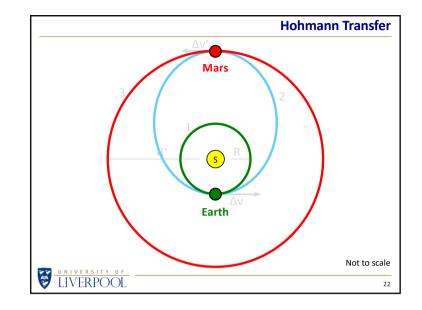


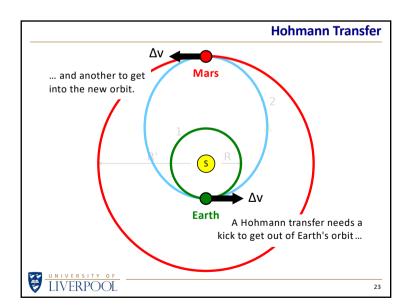


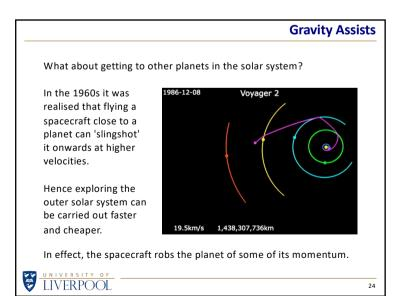


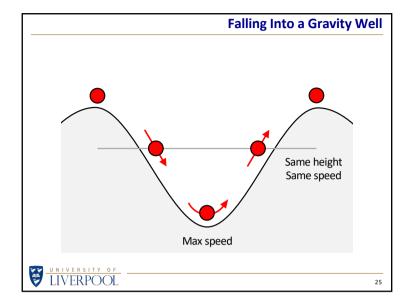
- 5 -

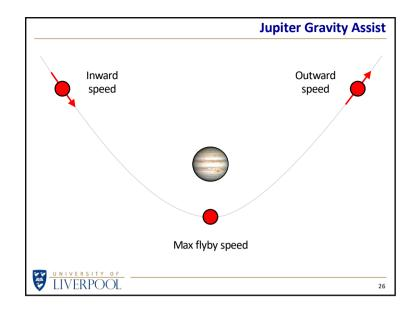


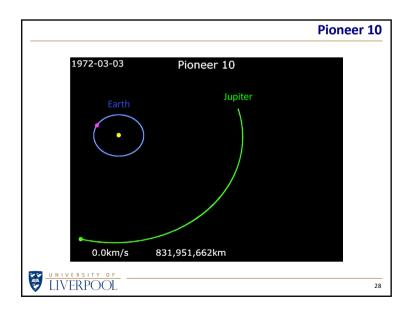


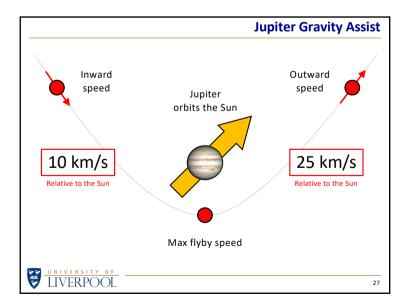








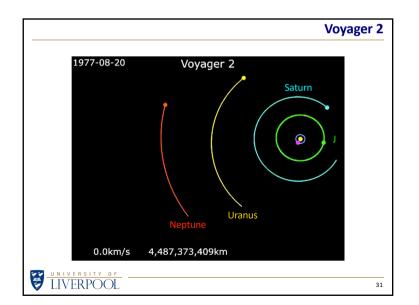


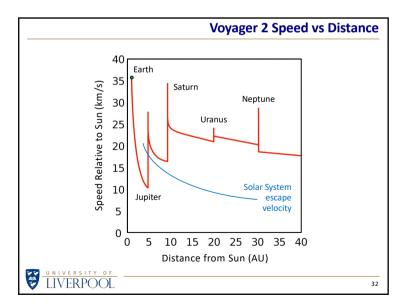


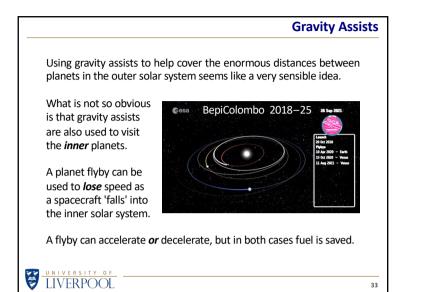


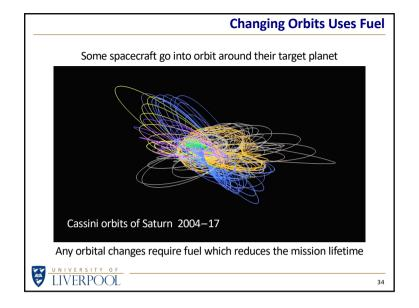


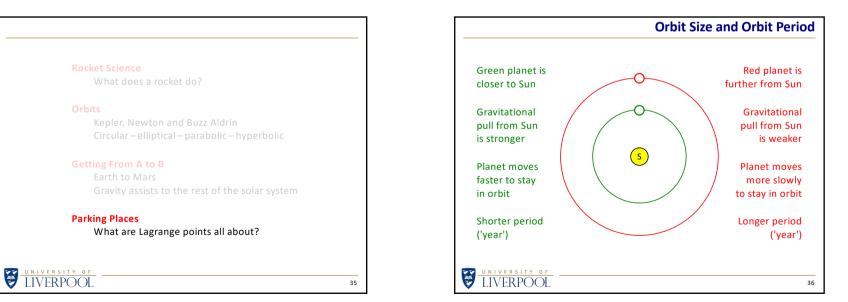


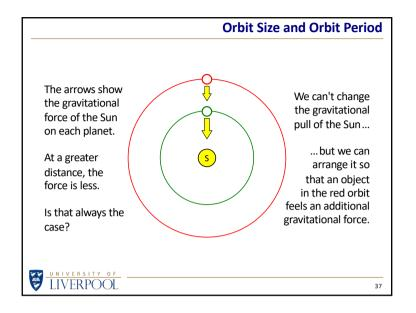


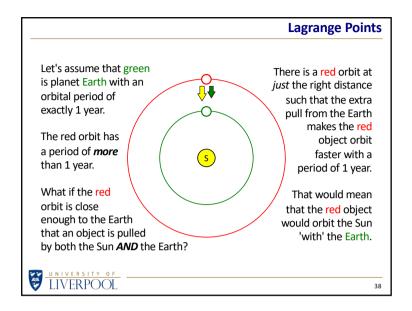


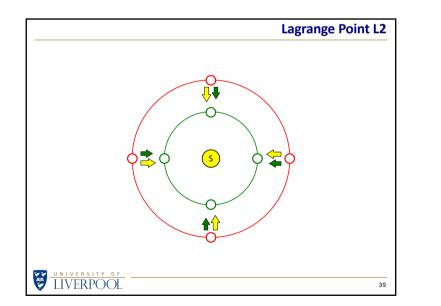


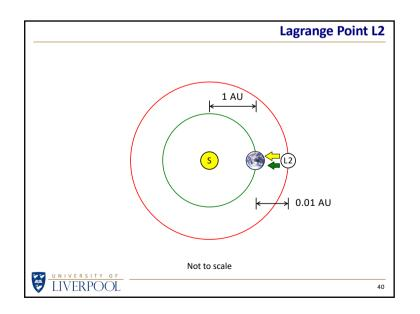


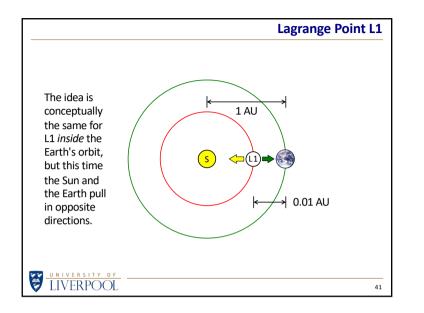


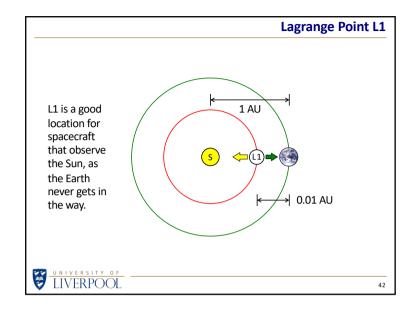


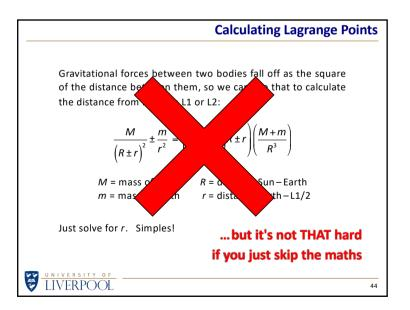


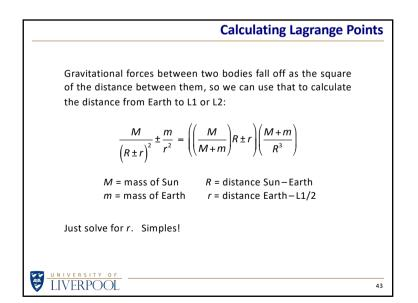


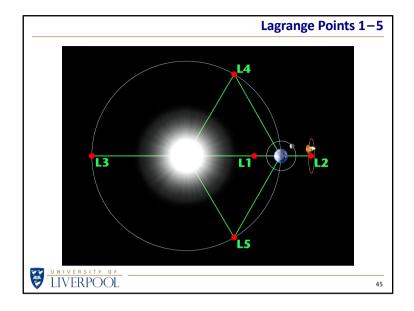


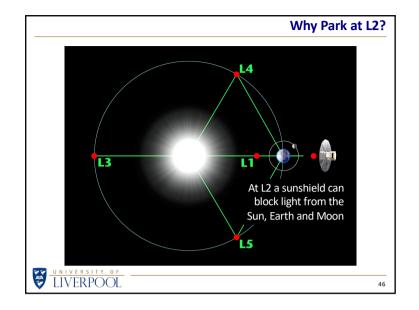


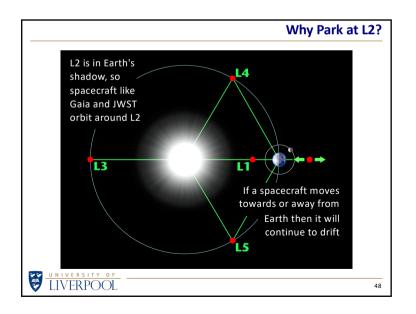


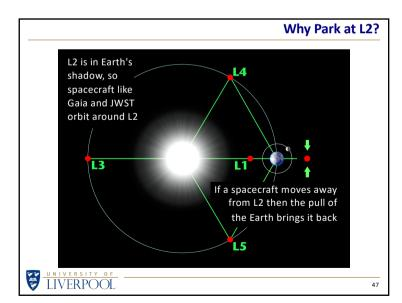












High

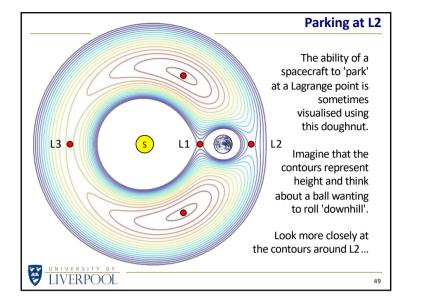
Low


Low

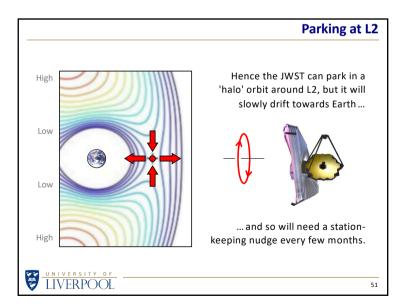
High

**H** 

LIVERSITY OF







Parking at L2

The arrows show the directions

of 'downhill' in the vicinity of L2.

L2 is not on a 'hilltop'.

L2 is at a saddle point.

L2 is *not* in a 'well'.

50

