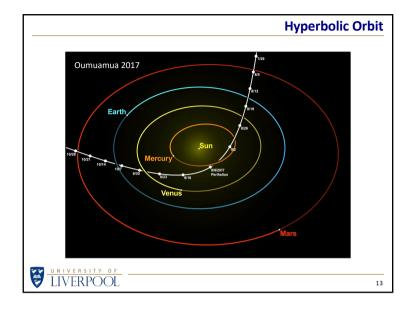
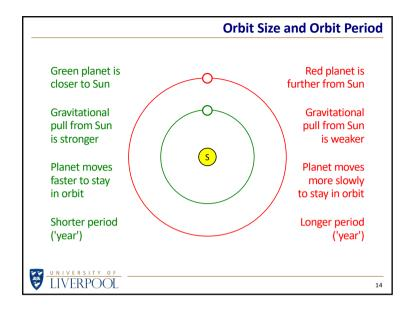
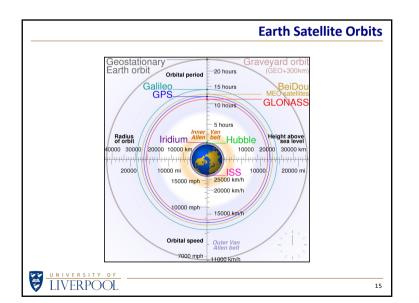
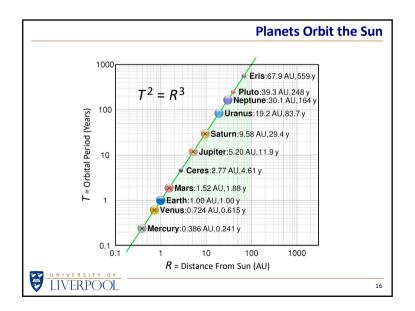



-3-




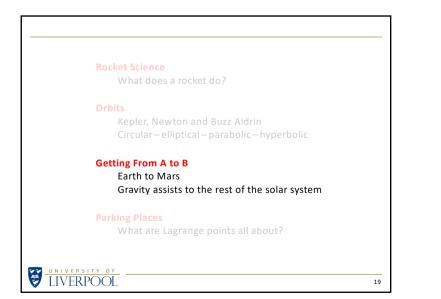


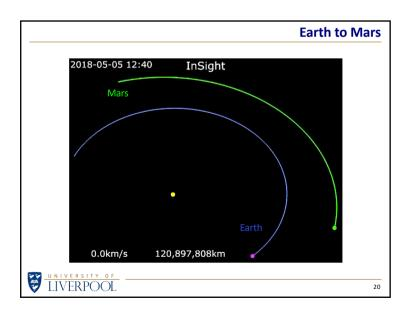




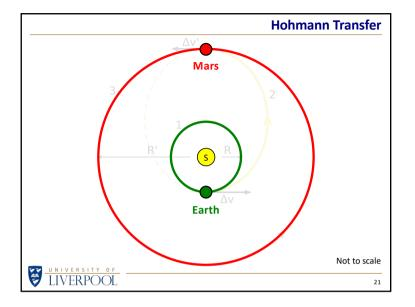


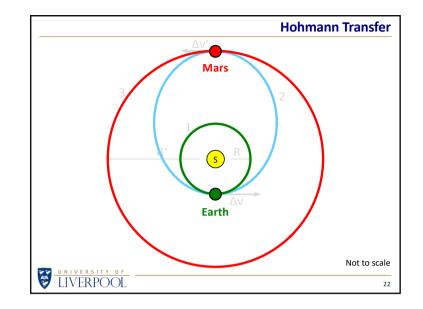


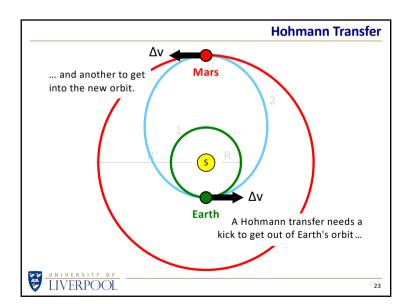


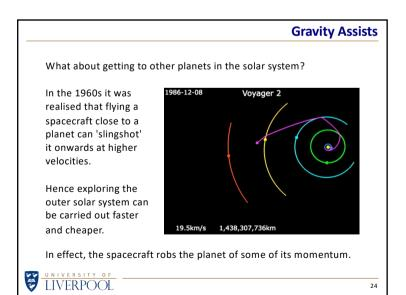


-5-

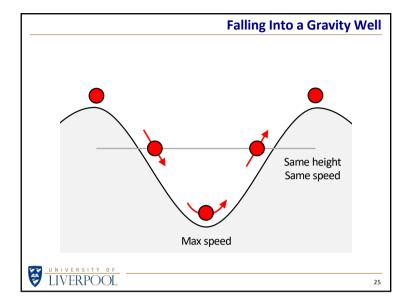


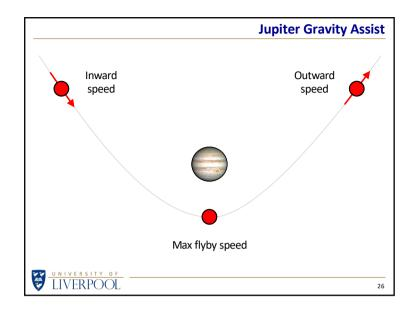





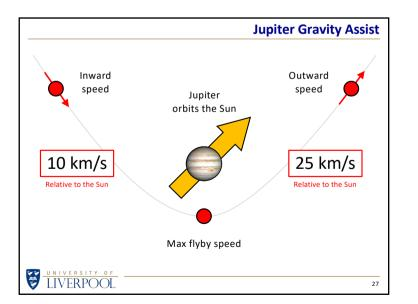


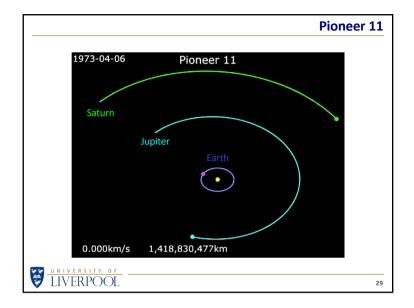
-6-




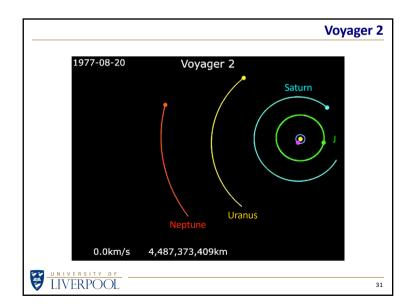


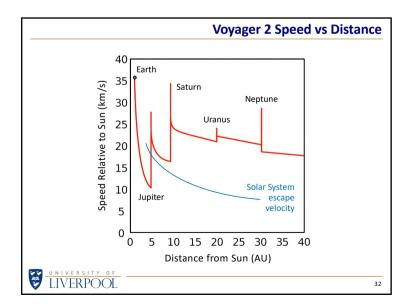


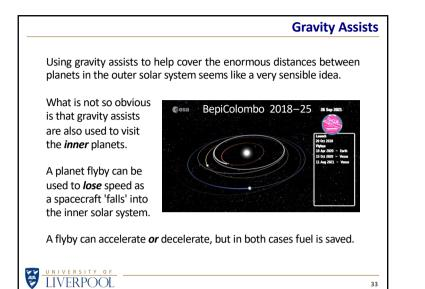


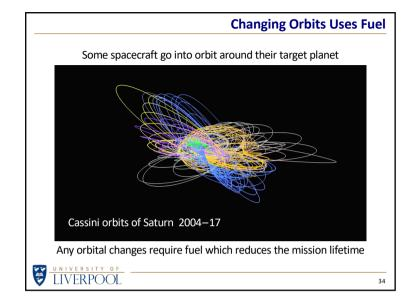





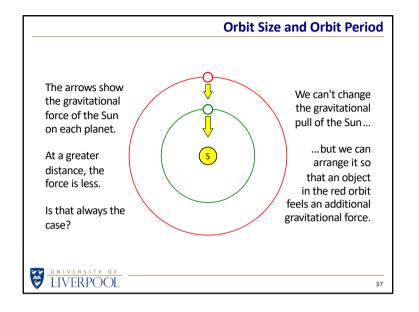


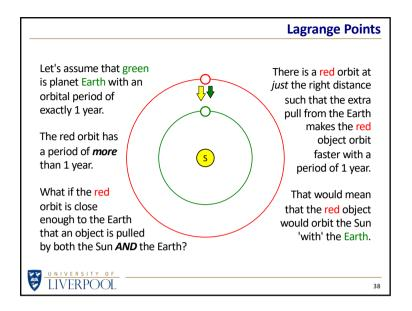


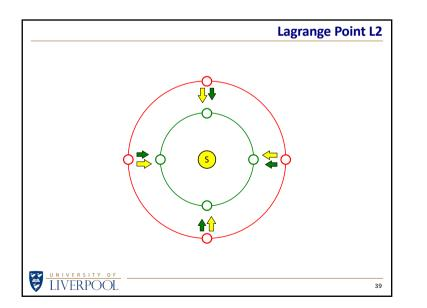


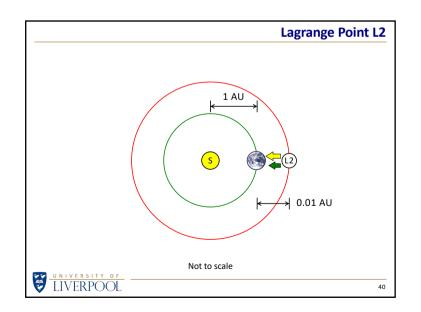


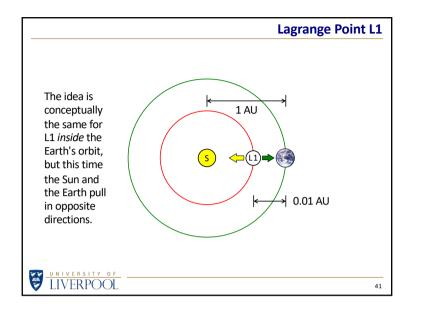


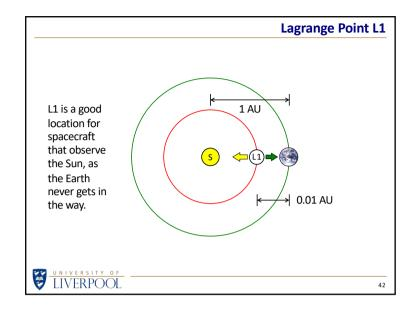


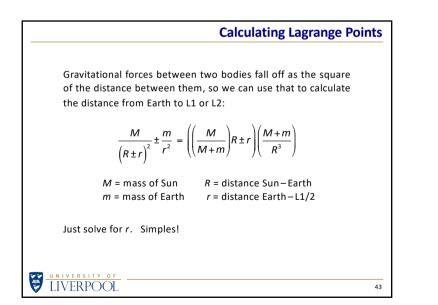


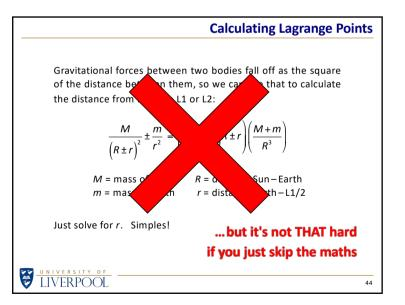


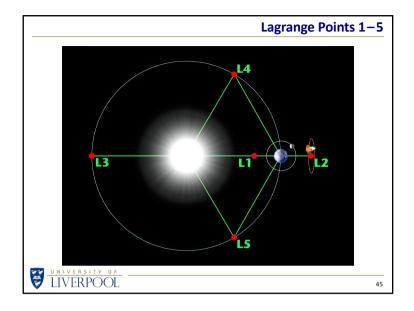


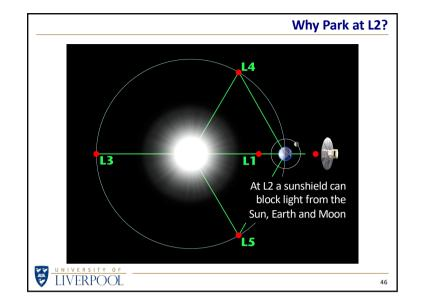


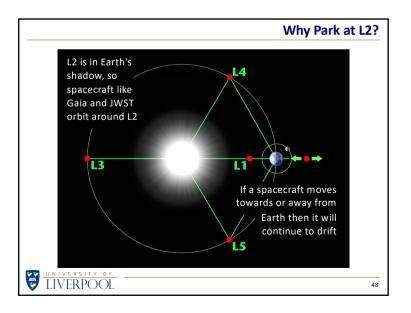


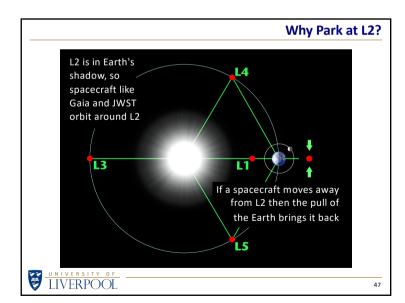






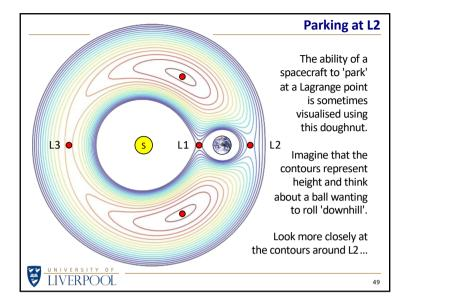


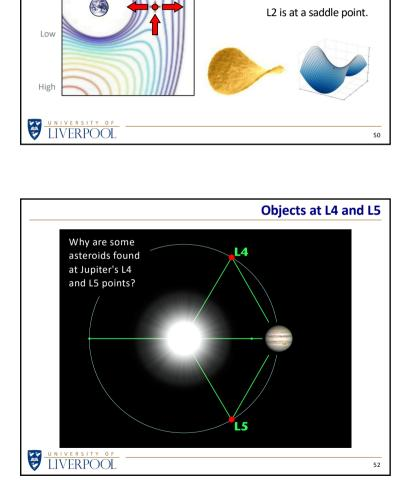


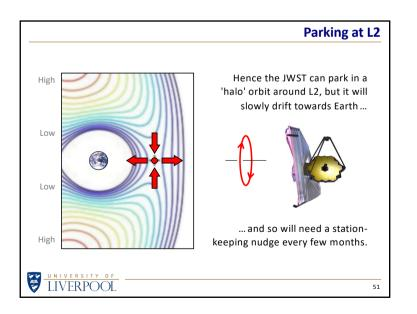


High

Low







Parking at L2

The arrows show the directions

of 'downhill' in the vicinity of L2.

L2 is not on a 'hilltop'.

L2 is *not* in a 'well'.

